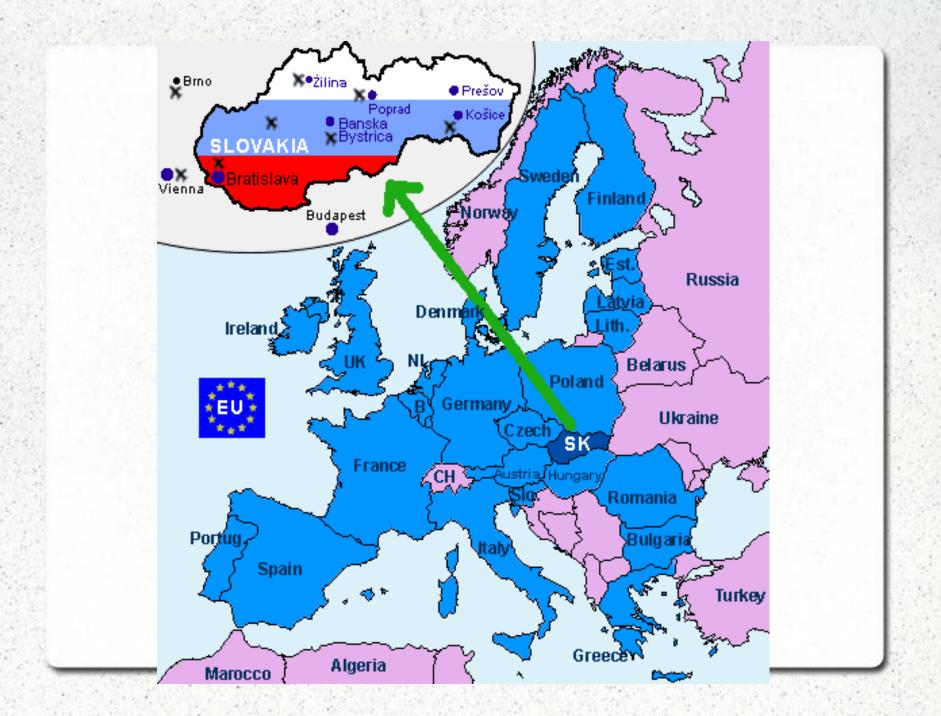
Slovakia





General information

• Area: 49 035 km2

• **Population:** 5 500 000

• Location: Central Europe

• Official name: Slovak Republic (SR)

• State formation date: 1 January 1993

• State system: republic

• Political system: parliamentary democracy

• President: Andrej Kiska

• Currency: Euro

• EU member since 1 May 2004

FLAG



The biggest cities and intreresting places



Bratislava the Capital of the Slovak Republic







Slovak national theatre



The old building

The new building



Grassalkovich Palace - presidential Palace



Danube







the **second** biggest river in **Europe** – creates the our state boundary with Austria and Hungary.

Other big cities

Košice



State Theatre Košice



Cathedral of St. Elisabeth.

Trnava









Banská Bystrica

Cities registered in UNESCO



Bardejov







Banská Štiavnica










Levoča



Gothic altar- 18,62m



Vlkolinec












Tourism in SLOVAKIA





Castles

Bojnice







Trenčín castle









Zvolen

Orava castle










Spiš castle

High Tatras – the biggest mountain in Slovakia














Low Tatras








Slovak paradise






12 of Slovak caves are open for public



Dobšinská ice cave



Demänovská ice cave



Ochtinská aragonite cave









Holiday resorts

The dam Liptovská Mara





Orava dam





The river Dunajec

National Park Pieniny on the traditional wooden boats











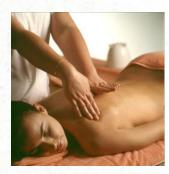
Spas and mineral springs

Piešť any





Dudince







Turčianske Teplice



Sport












Traditional hand made products from Slovakia





Traditional folk costumes

from different regions of Slovakia











Wooden churches - registered in UNESCO



FUJARA - traditional slovak musical instrument









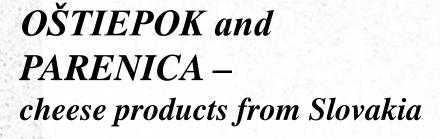




National food - BRYDZOVÉ HALUŠKY

Potato dumplings with special sheep cheese









Thank you for your attention

